Maine Floodplain Management Decision Tree for Flood Hazard Development Permits

Please check appropriate boxes.

Is the development in the floodplain as shown on the Community's flood map? \Box yes \Box no

If yes, go to page 2.

If no, no flood hazard permit required.

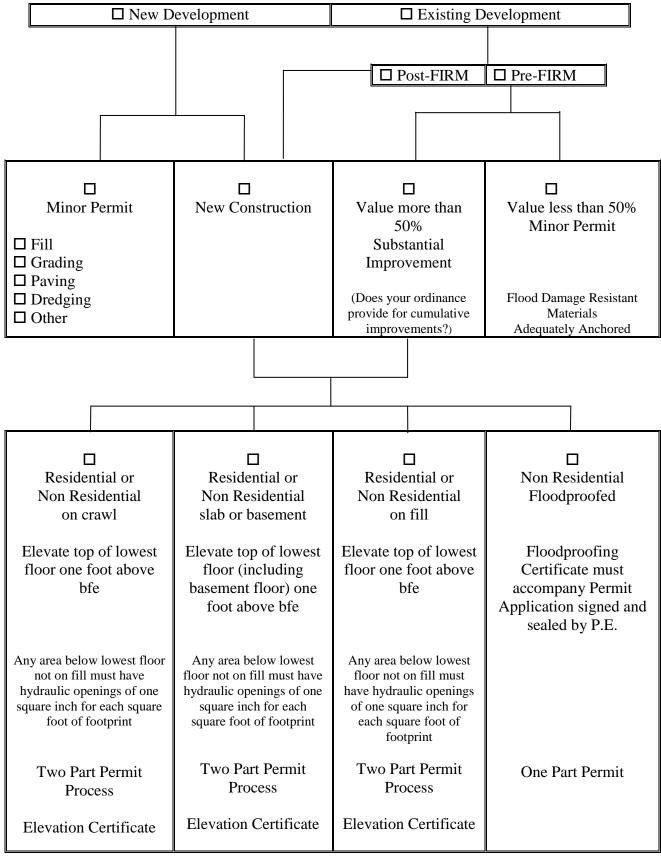
(A completed copy of this form should accompany each Flood Hazard Development Permit Application file)

 $\label{eq:codes} $$ $$ Odes Floodplain Town Specific Forms 2. Decision Tree. doc $$$

March 7, 2003

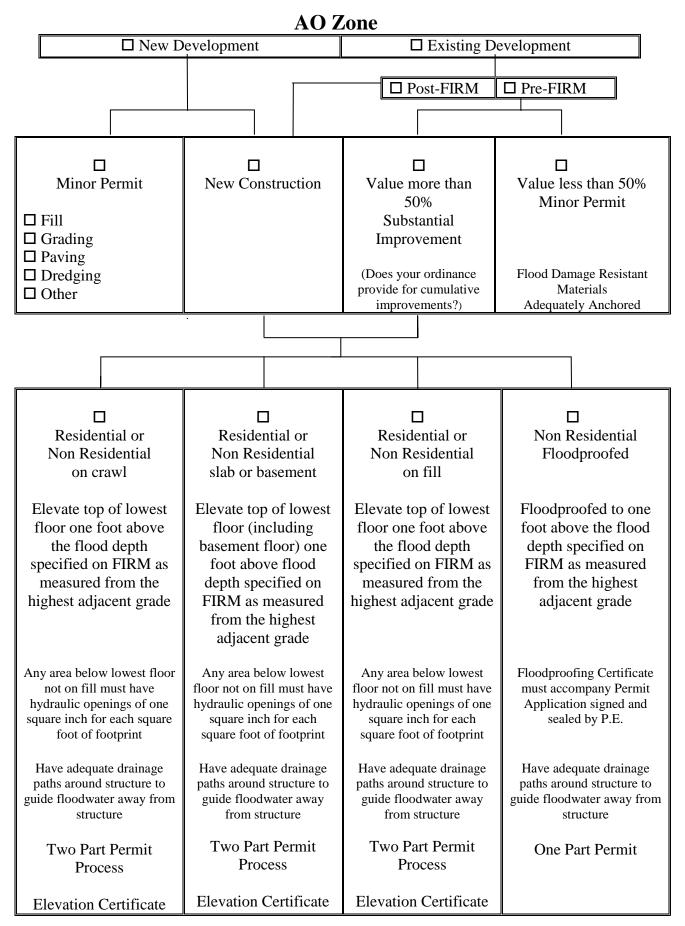
2
Are other permits required (i.e., federal or state)?
\Box If yes, advise applicant of what additional permits are needed.
Request copy for attachment to Flood Hazard Development Permit Application.
[Application may be made but permit shall not be issued until other permits are provided.] Go to section 2.
If no, proceed with Flood Hazard Development Permit Application. Go to section 2.
Section 2
Is the development in a Special Flood Hazard Zone A, A1-30, AE, or AH but <u>not</u> in the floodway ¹ ? yes \Box no If yes, go to page 3. If no, continue.
Is the development in Zone AO? □ yes □ no
If yes, go to page 4. If no, continue.
Is the development in the Floodway? □ yes □ no
If yes, go to page 5. If no, continue.
Is the development in Zone V1-30 or VE? □ yes □ no
If yes, go to page 6. If no, start over.

¹ In Unnumbered A-Zones for riverine areas, the floodway is considered to be ¹/₂ the width of the floodplain as measured from the water's edge to the upland limit of the floodplain measured perpendicular to the stream or river.

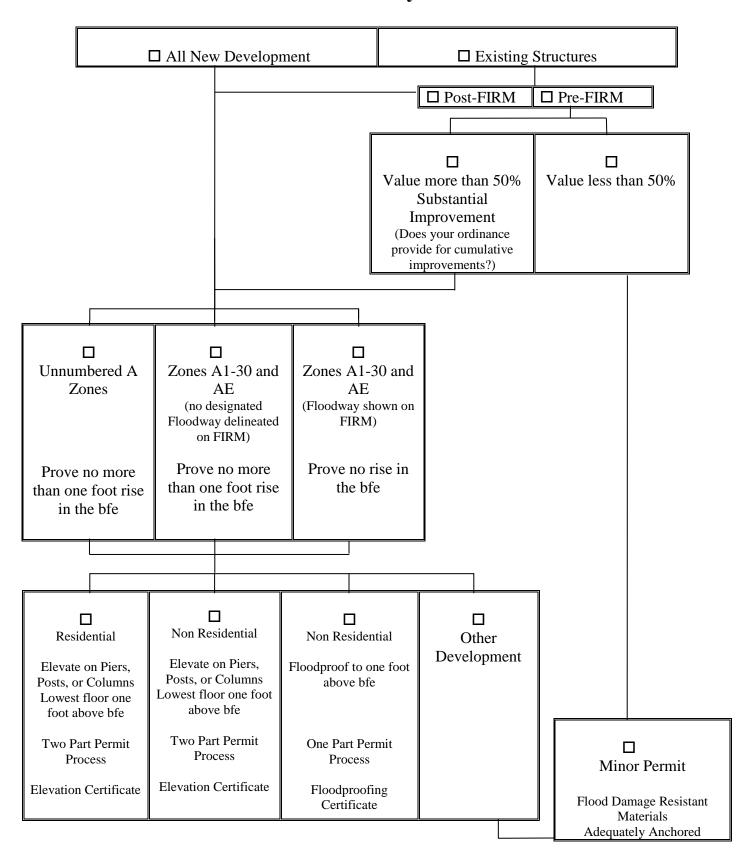


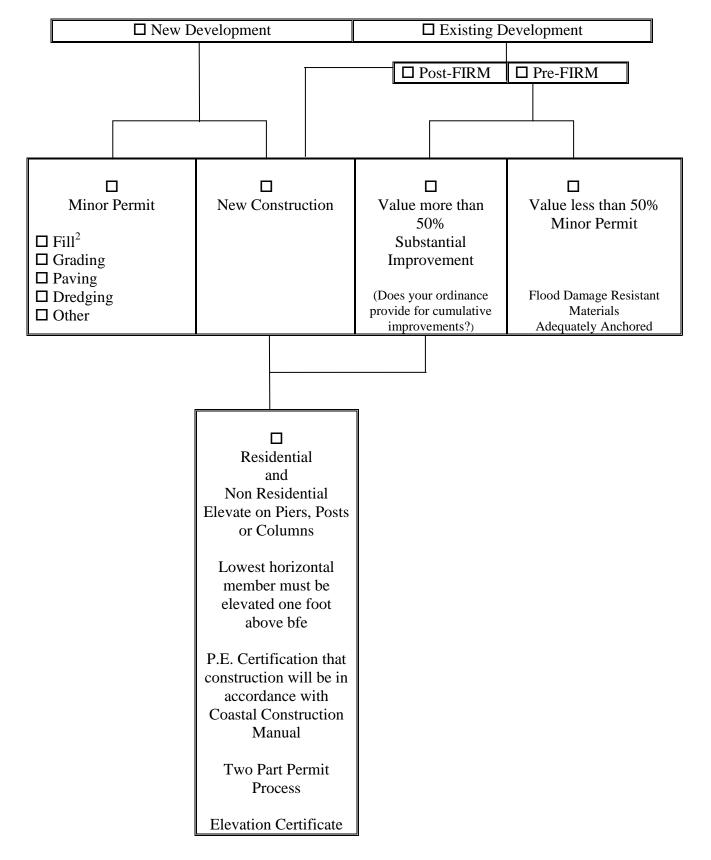
A, A1-30, AE and AH Zones [Not in Floodway]

\\Tops-nas01\Codes\Floodplain\Town Specfic\Forms\2.Decision Tree.doc



Floodway





V1-30 and VE Zones

 $^{^2}$ Not for construction of a walled and roofed structure. $\label{eq:loodplain} $$ \resp. $$